

Nattivak Hunters & Trappers Association. Box 10 Qikiqtarjuaq, NUNAVUT, Canada XOA 0B0

Phone: 867- 927 - 8836 Fax: 867-927-8525 Email: nattivak_hta@giniq.com

June 26th, 2013

Jim Noble Executive Director Nunavut Wildlife Management Board Box 1379, Iqaluit, NU X0A 0H0

Dear Mr. Noble,

Re: 100 MT Inshore Exploratory Turbot Allocation in NAFO Division 0A for 2013

On May 10th, 2013 Nattivak HTA wrote to NWMB requesting that NWMB modify the conditions for harvesting the 100 tonne inshore exploratory turbot quota in NAFO Division 0A for 2013 to permit the fishery to be conducted in the area adjacent to Broughton Island but outside the Nunavut Settlement Area.

We are advised that our application was presented to the NWMB at its June meeting and that after discussing our proposal at its in-camera meeting in Rankin Inlet on June 14th the Board has decided to hold a written hearing on the proposal.

Nattivak HTA hereby confirms that it is requesting from NWMB the same decision by way of the written hearing as it had previously requested in its letter on May 10th. It further requests that all documentation that it filed with NWMB in support of its May 10th request be now filed for the written hearing, including the Emerging Fisheries License Application and supporting documentation that was filed with Fisheries and Oceans Canada on May 10th, 2013.

In this letter Nattivak HTA would like to provide the following additional information by way of clarification to its submission to NWMB:

- 1. Nattivak HTA is committed to offering all the catch from this fishery to the fish processing plant in Pangnirtung for processing. This offer has already been made by the General Manager of the vessel operator, Arctic Fishery Alliance, to the General Manager of Pangnirtung Fisheries. The commercial terms of the processing arrangement between the parties, including price, remains as an outstanding issue to be addressed prior to the commencement of the fishery.
- 2. Nattiivak HTA proposes to conduct the exploratory fishery in the area outlined in yellow on the map submitted to NWMB May 10th utilizing the vessel Atlantic Prospect and commits in any event that the vessel's fishing activity will be conducted within an area not to exceed a 50 nautical mile radius from Qikiqtarjuaq.
- 3. Nattivak HTA confirms its request is to fish the 100 mt as an exploratory quota as opposed to a commercial quota.

- 4. Copies of our May 10th proposal to NWMB were sent to the following parties:
 - Honourable James Arreak, Minister of Environment, GN
 - Cathy Towtongie, President, Nunavut Tunngavik Inc.
 - Jason Mikki, Qikiqtaaluk Regional Coordinator, Qikiqtaaluk Wildlife Board
 - Larry Dow, Area Director Nunavut, Fisheries and Oceans Canada
 - Members of the Nunavut Offshore Allocations Holders Association, as follows:
 - Peter Keenainak, Vice-President Qikiqtaaluk Corporation
 - Jacopie Maniapik, Chairman Baffin Fisheries Coalition
 - Johnny Mike President Cumberland Sound Fisheries Ltd
 - Lootie Toomasie, President Arctic Fishery Alliance L.P.

None of the above parties responded to Nattivak HTA, except for the Baffin Fisheries Coalition which responded to NWMB by letter dated June 3rd, 2013.

- 5. Our comments with respect to the BFC letter to NWMB are as follows. BFC is mistaken when it states"... that the vessel indicated does not have freezing capacity, therefore it appears that this is another way for an existing allocation holder to gain more access to the existing offshore allocations." While the vessel did not have freezing capacity when owned by the previous owner, AFA has confirmed to us that it will be installing blast freezing capacity in the fish hold prior to the vessel conducting the proposed exploratory fishery so that the Atlantic Prospect will have the capability to freeze the catch from the 100 mt exploratory fishery on board as was stated in our May 10th proposal to NWMB. AFA further confirms to us that its interest in conducting the exploratory fishery for Nattivak HTA is to assist it in the development of a community based fishery and is in no way an attempt to gain access to offshore allocations. Further, we are advised by AFA that its other vessel Suvak will be conducting a commercial fishery using gill-nets in another area of Division 0A that is 130 nautical miles northeast of Qikiqtarjuaq during the 2013 fishing season and will not be available to undertake an exploratory fishery near Broughton Island.
- 6. This request to NWMB should not in any manner be considered an attempt to change the 100 MT inshore development quota into an offshore quota. It is simply to provide the flexibility to fish in deep water just beyond the NSA in the hope that fishable concentrations of turbot can be found to support the development of a near-shore fishery based in Qikiqtarjuaq.

Should you have any questions or inquires in relation to this matter, please feel free to contact me during regular business hours at (867) 927-8836 or by email at nattivak_hta@qiniq.com

Sincerely,

Samuel Nuqingaq

Chairman Nattivak HTA



Nattivak Hunters & Trappers Association. Box 10 Qikiqtarjuaq, NUNAVUT, Canada XOA 0B0

Phone: 867- 927 - 8836 Fax: 867-927-8525 Email: nattivak_hta@qiniq.com

May 10th, 2013

Jim Noble Executive Director Nunavut Wildlife Management Board Box 1379, Iqaluit, NU X0A 0H0

Dear Jim,

Re: 100 MT Inshore Exploratory Turbot Allocation in NAFO Division 0A for 2013

Attached is a copy of the request by Nattivak HTA to modify the conditions for harvesting the 100 tonne inshore exploratory turbot quota in NAFO Division 0A for 2013 to permit the fishery to be conducted in the area adjacent to Broughton Island but outside the Nunavut Settlement Area.

We ask that our application be presented to the NWMB at their June 11th meeting.

Should you have any questions or inquires in relation to this matter, please feel free to contact me during regular business hours at (867) 927-8836 or by email at nattivak_hta@qiniq.com

Sincerely.

Samuel Nugingaq

Chairman Nattivak HTA

Copies:

Honourable James Arreak, Minister of Environment, GN Cathy Towtongie, President, Nunavut Tunngavik Inc. Jason Mikki,Qikiqtaaluk Regional Coordinator, Qikiqtaaluk Wildlife Board Larry Dow, Area Director – Nunavut, Fisheries and Oceans Canada

Nunavut Offshore Allocations Holders Association:

Peter Keenainak, Vice-President - Qikiqtaaluk Corporation Jacopie Maniapik, Chairman — Baffin Fisheries Coalition Johnny Mike — President - Cumberland Sound Fisheries Ltd Lootie Toomasie, President - Arctic Fishery Alliance L.P.

Request by Nattivak HTA to NWMB, DFO and QWB to modify the conditions for harvesting the 100 mt inshore exploratory turbot quota in NAFO Division 0A

Throughout this document there is reference to the "inshore" fishery. This term is used to distinguish this fishery from the "offshore" fishery. The distinction between the two is that in the offshore fishery, all processing of the catch to a finished product state for sale and export is done on board the fishing vessel (which is set up as a freezer vessel with a CFIA approved processing factory) whereas in the inshore fishery the catch is brought to shore where the processing and freezing to a finished product state for sale and export takes place in a shore-based CFIA approved plant. The distinction between inshore and offshore is not dependent on the distance from shore where the fish is caught, such as inside the NSA, as many inshore vessels (depending on their size) can efficiently operate much longer distances from shore than 12 miles. Perhaps a more appropriate term might be "community-based fishery" rather than "inshore fishery".

Objectives of 2013 Exploratory Fishery

The particular objectives that we wish to achieve from the exploratory fishery in 2013 are to develop answers to the following questions so that decisions can be made regarding investments in boats and infrastructure required for a community-based turbot fishery:

- How far offshore is it feasible to fish?
- What size boat would be required?
- How much tide is there?
- What type of bottom rocky or mud?
- What would be the catch rates in different areas and water depths?
- Are there any sharks in the area at this time of year?

Background - 2011 Exploratory Fishery

In 2011, Nattivak HTA received a 70 MT inshore exploratory turbot quota in 0A from QWB. Nattivak was able to fulfill its commitment to conduct an exploratory fishery for this quota by hiring the 87 foot freezer vessel the Abigail Grace, rigged for gill-net fishing, to conduct the fishery at the mouth of three fiords which converge southeast of Broughton Island plus an area directly east of Broughton Island.

The exploratory fishery commenced September 24th, 2011 with the arrival of the vessel at Qikiqtarjuaq. The vessel then proceeded to place nine strings of gillnets (410 nets in total) in various locations (see attached map) near Broughton Island within the Nunavut Settlement Area (NSA). The exploratory fishery ended October 4th, when all the gear was taken on board the vessel, as there was insufficient catches of turbot to justify setting the gear back in the water, and the vessel returned to Qikiqtarjuaq.

Despite low catches of turbot within the exploratory area the Captain of the Abigail Grace was encouraged by some positive signs of turbot — especially in the area east of Broughton Island - that were encountered and he felt that under certain conditions there could be a small near shore turbot fishery for the community of Qikiqtarjuaq. His report is attached. The fishery did encounter some incidental catches of Greenland sharks.

Background - 2012 Exploratory Fishery

Building on the experience gained during the 2011 exploratory fishery, the focus for the 2012 fishery was on the area immediately to the east of Broughton Island where very few sharks were encountered, there were good signs of turbot and the bottom was very good.

This area is part of a deep water channel (water depths of 200 to 600+ fathoms which is conducive to turbot) that extends from Broughton Island to the offshore areas of Division 0A and it is believed that the channel may serve as a passage whereby the turbot migrate from the deeper offshore waters to areas closer to Qikiqtarjuaq. Two-thirds of the exploratory fishing took place in this area during 2011. The effort could not be sustained as catch levels were too low within the NSA and the vessel had to leave the area without fully completing the exploratory fishery.

During 2012, it was intended to commence the exploratory fishery in this same area immediately adjacent to Broughton Island, however effort it was planned to direct the fishing effort outside the NSA in the deep water channel so that we could more fully identify the extent of the resource adjacent to our community and thereby develop a community-based inshore fishery.

The proposed exploratory area is outlined in yellow on the attached map and could likely extend for about 20 to 30 miles beyond the NSA. We believe this is still a practical distance for inshore fishing boats based in Qikiqtarjuaq to profitably and safely prosecute this fishery in the future.

Nattivak HTO had secured an agreement to hire the vessel Royal Venture, an 89 foot factory freezer equipped for gillnetting to conduct the exploratory fishery in 2012. As it was known that the 2011 exploratory fishery inside the NSA near Broughton Island did not produce any positive results, the vessel owner was not prepared to undertake an exploratory fishery in this same area as it would not be productive unless (as discussed previously) the vessel could

continue the exploratory fishery in the deep water channel outside the NSA until it encountered commercial quantities of turbot.

Accordingly, Nattivak requested that the NWMB and DFO permit it to conduct the 100 MT exploratory turbot fishery for 2012 both inside and outside the NSA in the waters adjacent to Broughton Island as it had proposed.

At its September 2012, meeting the NWMB declined Nattivak's request but advised that it would work with Nattivak during the coming year to facilitate its intention to develop a viable turbot fishery adjacent to Qikiqtarjuaq.

Consequently, Nattivak could not conduct the exploratory fishery during 2012 as planned, but looked forward to doing so during 2013.

Plans for 2013 Exploratory Fishery and Request for Temporary Exemption from NWMB/DFO/QWB

For 2013 the Qikiqtaaluk Wildlife Board sub-allocated the entire 100 mt inshore exploratory turbot quota in NAFO Division 0A to Nattivak HTA.

Nattivak is an owner in Arctic Fishery Alliance (AFA) which will make available its newly-acquired 99 foot fishing vessel, currently named "Atlantic Prospect" equipped for hook and line fishing to conduct the exploratory fishery in 2013. The fishery will be conducted in the area east of Broughton Island as was proposed in 2012 and the fishery will be conducted in a similar manner as was proposed for 2012 except that the fishing gear will be hand-baited hook and line instead of gill-nets. Local crew from the Qikiqtarjuaq community will be hired to fish on the vessel and the vessel will carry a DFO approved fisheries observer who will ensure adherence to DFO sampling protocol and regulations. The catch will be frozen on board the vessel and delivered to the Pangnirtung plant for processing.

Accordingly, Nattivak HTA requests that NWMB, DFO and QWB permit it to conduct the 2013 exploratory turbot fishery as proposed in the area adjacent to Broughton Island but outside the NSA.

Samuel Nuqingaq

Chairman

Nattivak HTA

May 10th, **201**3

Report by the Captain of the Fishing Vessel Abigail Grace on an Exploratory Turbot Fishery inside the Nunavut Settlement Area conducted for the Nattivak Hunters & Trappers Association in 2011

On Sept 25th, 2011, I set 9 strings of gillnets for Nattivak Hunters & Trappers Association. A total of 410 Gillnets were set in 9 strings. 5 strings of 50 nets and 4 strings of 40 nets.

3 strings were set inside the Fiord at the mouth of Maktac and Coronation Fiord in depths from 194 FM to 339 FM. We encountered skate and Flounder and a few Ground Sharks on 2 strings further in the Fiord. A lot of Ground Sharks at mouth of Fiord in deeper water string. As well, if not for the abundance of Ground Sharks there could be Turbot in these depths. 3 strings of 40 nets were set inside the Fiord at positions:

<u>Start</u>	<u>End</u>
1. N 67°18.46	N 67°17.61
W 64°12.74	W 64°08.49
194 FM	219 FM

Note: (40 Nets) Few Ground Sharks an we also caught Skate, Flounder and 5 lbs of Turbot.

2. N 67°17.40	N 67°17.18
W 64°01.16	W 63°56.81
329 FM	335 FM

Note: (40 Nets) Same as #1 but had 20 lbs of Turbot. A few very small Turbot as well.

3. N 67°44.21	N 67°16.48
W 63°25.60	W 63°21.93
339 FM	329 FM

Note: (40 Nets) We had approximately 5 to 6 Ground Sharks per net on SW end. A few Skate, Flounder and 5 lbs Turbot.

6 strings were set from 14 NM NE of Broughton Island to 0.5 NM SE of Broughton Island. I covered depths from 224 FM to 374 FM in this area. We encountered a great deal of ice moving through this area at 1 to 1.6 knots. It was definitely a sign in that turbot could be in these locations at a different time of the year.

4. N 67°44.21 N 67°42.10 W 63°25.73 W 63°22.65 334 FM 330 FM

Note: (50 Nets) A few Skate, Flounder and 75 lbs of Turbot.

5. N 67°40.05 N 67°41.91 W 63°26.49 W 63°31.52 328 FM 213FM

Note: (50 Nets) Same as #4

6. N 67°26.92 N 67°29.42 W 63°35.45 W 63°34.47 352 FM 369 FM

Note: (50 Nets) Same as #5

7. N 67°35.75 N 67°37.39 W 63°29.36 W 63°27.85 231 FM 272 FM

Note: (50 Nets) A few Ground Sharks, noticed a few more Flounder on this string. A few Skate and 50 lbs of Turbot. No Ground Sharks.

8. N 67°37.75 N 67°35.38 W 63°59.69 W 63°41.09 271 FM 340 FM

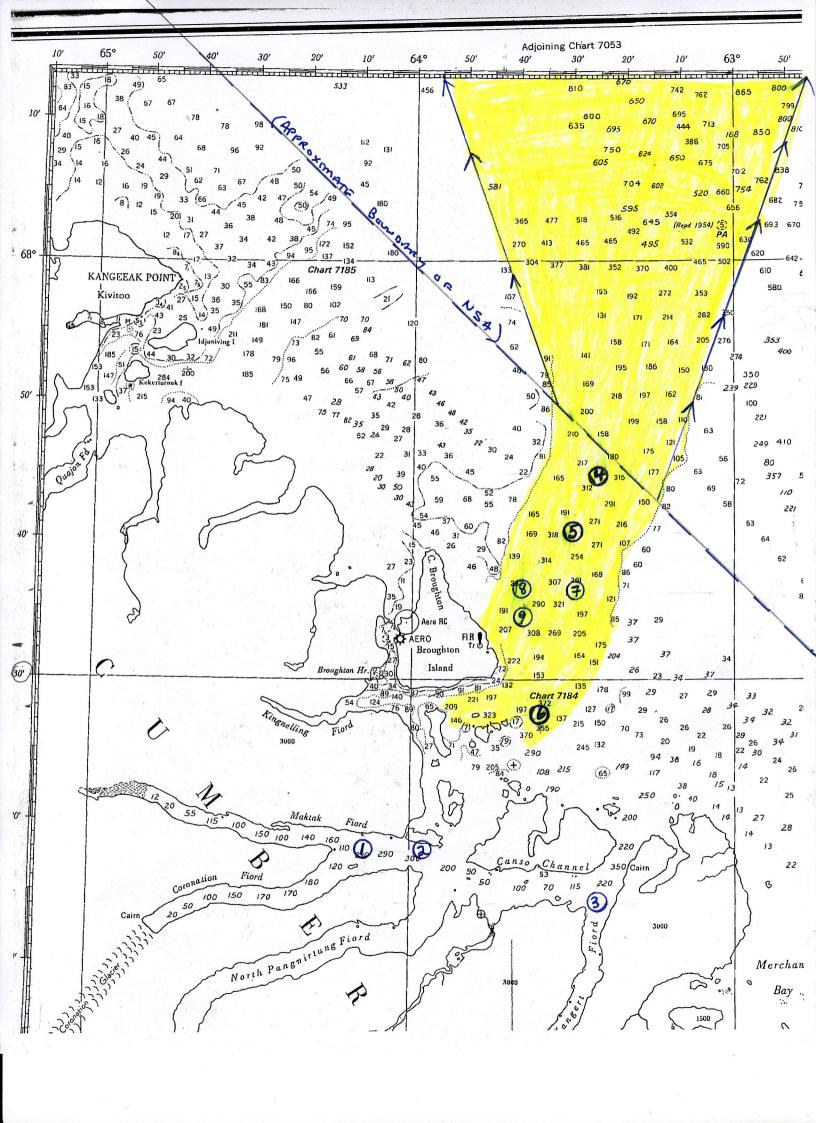
Note: (50 Nets) This was our best string out of 9. We seen promising signs for Turbot. We caught 110 lbs of Turbot and most Turbot were average size fish. Typical to OB. Also about 80 lbs of Skate and 20-30 lbs of Flounder. Very good bottom. No Ground Sharks.

9. N 67°34.83 N 67°33.03 W 63°39.19 W 63°39.55 311 FM 370 FM

Note: (50 Nets) 40 lbs of Turbot. A lot of kelp and orange flower pads. Quite a few Skate as well. Very good bottom.

I feel given the right time of year there could be a small turbot fishery for the community of Broughton Island. All the signs are here that Turbot should be in the area at certain times of year. I hope this information helps to determine the future of the Turbot fishery around Broughton Island.

Captain Jody Lee Wood, F/V Abigail Grace.



EMERGING FISHERIES LICENCE APPLICATION STAGE I and II

In light of an increasing interest in accessing new fisheries, the Emerging Fisheries Policy was developed in 1996 to clearly lay out the requirements that must be met and the procedures to follow before a new fishery can be initiated. The objective of this policy is to diversify fisheries and increase economic returns while ensuring conservation of the stocks and the sustainable use of fisheries resources. The policy includes provision for the establishment of a scientific base with which stock responses to new fishing pressures can be assessed.

This policy applies to all new fisheries undertaken in marine or fresh water areas where the Department of Fisheries and Oceans manages the fishery, except for requests from Aboriginal groups for food, social and ceremonial purposes. For further information, refer to the following website: http://www.dfo-mpo.gc.ca/communic/fish_man/nefp_e.htm

Important Information for Applicants:

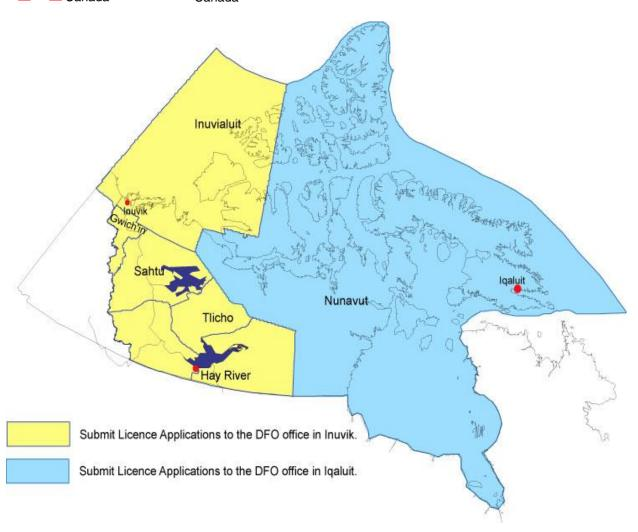
DFO has a policy of promoting increased Aboriginal participation in the management of fisheries, especially though co-management agreements, as well as providing economic development opportunities in existing and new fisheries. Accordingly, applications by Aboriginal communities will be given special consideration by DFO.

Aside from the special consideration given to Aboriginal participation, Feasiblilty (Stage I) licence holders will be given priority over new applicants for exploratory licences (Stage II) and Stage II licence holders will given priority for regular licences (Stage III - Commercial Fishing) over new applicants.

IF YOU NEED CLARIFICATION ON ANY PART OF THE APPLICATION FORM OR ARE UNSURE WHICH STAGE YOUR APPLICATION SHOULD FALL INTO, PLEASE CONTACT THE APPROPRIATE AREA OFFICE.

- 1. Applicants should allow a **minimum** of **three months** prior to the planned start of fishing activities for the review of <u>complete</u> applications.
- 2. Applicants are required to notify Aboriginal groups, industry and the public regarding proposed fishing activities and provide an opportunity for their review and input. Proof of consultation should be included with the application to DFO. Applications which do not contain information regarding consultation will be considered incomplete, and returned to the applicant.
- 3. Applicants are required to provide a detailed plan outlining proposed fishing activities. This includes an outline of research, management and conservation approaches as well as a cost of these approaches.
- 4. Applicants may find some questions are not applicable to their proposed fishing activities. Enter N/A (Not Applicable) in that category and provide an explanation as to why the question is not applicable.
- 5. Successful applicants must, in consultation with DFO, prepare a catch and effort record system. This information will be available to the public.
- 6. Applicants will bear responsibility to maximize collection of scientific information from catches and for cooperative work with DFO scientists who will be responsible for analyzing the data/information obtained.
- 7. Applications will be assessed with a view to determine: feasibility of the fishery, the possible impacts of the fishing activity on the resource and possible sensitive benthic areas, the feasibility of monitoring, control and surveillance and where relevant, a small scale exploratory fishery with a view to seeking more information on the sensitive features of the area, the potential impacts of the proposed fishing activity and the potential economic viability of a future fishery.





NORTHWEST TERRITORIES	NUNAVUT TERRITORY
Submit Application to:	Submit Application to:
Fisheries and Oceans Canada	Fisheries and Oceans Canada
Inuvik Fisheries Management	Fisheries Management
#1 Arctic Road, Inuvik	P.O. Box 358
Box 1871, Inuvik NT	Iqaluit, NU
X0E 0T0	X0A 0H0
Attention: Inuvik Licensing Administrator	Attention: Fishery ManagementTechnician
Telephone: (867) 777-7500	Telephone: (867) 979-8000
Fax: (867) 777-7501	Fax: (867) 979-8039
E-mail: XCA-inuvikpermit@dfo-mpo.gc.ca	E-mail: XCA-NUpermit@dfo-mpo.gc.ca



DEFINITIONS:

Coral: A rocklike deposit consisting of chiefly colonial marine polyps of the class Anthozoa that secrete calcareous skeletons. Coral deposits often accumulate to form reefs or islands.

Consultation: a meeting to discuss, decide, or plan something.

Consultation with Aboriginal groups should be undertaken well ahead of planned activity to ensure adequate time and may include, but is not limited to the following: letters to Aboriginal groups outlining your proposed fishing activities and inviting comments back; phone calls; face to face meetings with the Aboriginal groups to discuss the proposal in depth. Ensure all groups who may have an interest are contacted and that all relevant information is provided.

Frontier area: A marine ecosystem area in deep water (deeper than 2000m) or in the arctic, where there is no history of fishing and little if any information is available concerning the benthic features (habitat, communities and species) and the impacts of fishing on these features.

Nursery area: A physical area within a waterbody (either marine or freshwater) that identifies where a species raises its newborn, this area may or may not be different from the Spawning Area in the case of fish species.

Overwintering area: A habitat used by a species to survive the winter.

Polynya: An area of open water surrounded by sea ice.

Sensitive benthic area: Areas of the seafloor where benthic habitat, communities and species are determined to be ecologically or biologically significant and are particularly sensitive and vulnerable to a proposed or ongoing fishing activity.

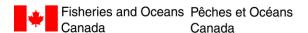
Spawning area: A Spawning Area is a physical area within a waterbody (marine or freshwater) that identifies where a species of fish habitually spawns.

Sponge reef: **S**ponge reefs are found off the coast of British Columbia in very deep waters and are considered to be "living fossils." These reefs serve an important ecological function as habitat, breeding and nursery areas for fish and invertebrates.

Tidal mixing zone: zone where freshwater runoff from the land intermingles with sea water.

Upwelling zone: A zone in which nutrient-rich water from a specified depth moves to the surface.





Emerging Fisheries Application Stage I and II

Name of applicant : Nattivak Hunter and Trappers Association				
Name of organization (if applicable):	Date of application (mm/dd/yyyy):			
Same as applicant	05/09/2013			
Address:				
Number/Street/P.O. Box: 10				
City: Qikiqtarjuaq				
Province/Territory: NU				
Postal Code: X0A 0B0				
Phone #:867-927-8836				
Fax #:867-927-8525				
e-mail: nattivak_hta@qiniq.com				
Start date of proposed fishing activity:	End date of proposed fishing activity:			
08/01/2013	11/10/2013			
(mm/dd/yyyy)	(mm/dd/yyyy)			
Vessel Master (if applicable):to be determined				
Personnel: (add rows or attach additional sheet(s) if space	ce insufficient) to be determined			
First Name:	Last Name:			
Vessel/Platform (if applicable):				
Name:	Atlantic Prospect			
CFV/Registration #:	100989			
Country of Registration:	Canada			
Objective of fishery: (check 1 box only)				

Stage I (Feasibility)

This stage is used to:

- 1. Determine if harvestable quantities of the species/stock known to be present in a particular fishing area exist;
- 2. Determine if the species/stock can be captured by a particular gear type; identify multi-species and environmental impacts; and
- 3. Determine if markets exist, and if so, the best approach for proceeding further, e.g. to Stage II.

Stage II (Exploratory)



This stage is reached if and as soon as feasibility has been demonstrated.

The objective of this stage is to:

- 1. Determine whether a species/stock can sustain a commercially viable operation; and
- 2. Collect biological data in order to build a preliminary database on stock abundance and distribution.



Fishing area:

FRESHWATER: attach map(s) and enter co-ordinates (Deg:Min:Sec) identifying the locations for all waterbodies of interest (give location of centre of each waterbody, or the upper and lower co-ordinates of stretch of river that is of interest)

MARINE: attach map and provide 4 geographic coordinates (Deg:Min:Sec) bounding the area of interest

NAFO Division 0A. See attached map outlining approximate boundaries of areas of interest.

Water body Name:

Latitude:Longitude:(Deg:Min:Sec)(Deg:Min:Sec)Latitude:Longitude:(Deg:Min:Sec)(Deg:Min:Sec)Latitude:Longitude:(Deg:Min:Sec)(Deg:Min:Sec)Latitude:Longitude:

(Deg:Min:Sec) (Deg:Min:Sec) (include more lines if necessary)

Where information is available, identify any physical or biological features in the proposed fishing area either important to the species of interest or other aquatic species (eg. spawning areas, overwintering areas, nursery areas, tidal mixing zones, polynyas, upwelling zones, deepwater corals, sponge reefs, etc.):

Provide detailed plan outlining proposed fishing activities: (include applicable CFIA inspection requirements, number of fishing days,.)

Attached

NOTE: To avoid delays in processing, applications at Stage I should provide a detailed plan to determine whether harvestable quantities exist. This should include a biological sampling design, number of fish that will be biologically sampled, sample data sheet, number of fishing days, number of fish required for dead sample and what the dead sample will be used for. **Stage I licences require the dead sample to be the minimum necessary for the purpose at hand.** Where there is reasonable expectation of survival or where expectation of survival is unknown, all other fish caught must be returned live and unharmed to the water from which they were taken. An effort based study (number of days fishing will take place, number tows or hours nets will be set at a given location, number of repetitions per site) may be appropriate in areas where distribution and abundance of the target stock is unknown.

Are other fishing activities (commercial, subsistence, recreational) conducted in the area of interest? (provide details including estimated annual harvest in kg if known)

Area is not fished commercially. There may be some subsistence fishing.

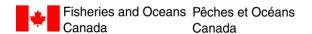
Target species/stock (list by common and/or scientific name, if Arctic char specify landlocked or sea-run): *Turbot (Greenland Halibut)* Reinhardtius hippoglossoides

Fishing gear (e.g. gillnets, longline, shrimp traps):

(include information appropriate to the gear type. e.g. number of nets, traps, etc., net length, mesh size, length of lines, no. hooks etc.)

Hand baited hook and line



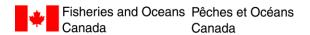


Summary of current	knowledge of tar	get species	in area of fishing act	ivity:
See attached.				
	environment : (eg.	impacts (by gear	ffects of proposed fi or removal) on species at r	
Requested allocatio				
	ore rows as necessary.	For Stage I plea	s (hours and minutes of soal ase be advised that the alloc	k time) / tows for effort cation request should be the
100 metric tonnes				
FRESHWATER (add a waterbody will be used)	additional lines if multipl	e species, multip	ole waterbodies or multiple	locations within a
Waterbody		Lo	cation (Deg:Min:Sec)	
			:	
•		• •	Hours:Minutes	
Tot. Weight (kg)	rot. Number	Seis	i iours.iviiiiutes	10W5
Waterbody		Lo	cation (Deg:Min:Sec)	
Species		_ Gear Type	:	
Tot. Weight (kg)			Hours:Minutes	
MARINE Use the categorarea if applicable, specify			dd lines as necessary. List N Area if known.	NAFO Convention Fishing
Fishing Area		Loc	ation (Deg:Min:Sec)	
Species		_ Gear T	ype: _hook and line	
•		_		
Tot. Weight (kg)	Tot. Number	Sets	Hours:Minutes	Tows
Fishing Area		Loca	ation (Deg:Min:Sec)	
Species			/pe:	
Tot. Weight (kg)	Tot. Number	Sets	Hours:Minutes	Tows
How will retained fis	` •	·	ntific investigation, sold , ma	rket testing etc.) Provide

Gutted and frozen at sea as head-on and tail on and at completion of fishing activity to be sold and offloaded at a processing plant (Pangnirtung) for further production and sale

NOTE: For Stage II licences attach proposed processing and marketing strategies including product forms, fish plants to be used and market destinations.





Has public notification/consultation taken place that allows for review and input by Aboriginal groups, industry and the public?
X Yes (outline below who was consulted and how notification/consultation was accomplished. attach letters of support etc. if obtained) No (consultation must be undertaken before application can be processed)
Nattivak HTO
Identify all sources of funding for this fishery:
Arctic Fishery Alliance in conjunction with NU funding agencies that it has approached for funding support.

