Mobile Caribou Conservation Measures



Kim Poole* Anne Gunn

Workshop on Protecting Caribou and their Habitat Iqaluit, November 2015 kpoole@aurorawildlife.com

Why mobile measures?

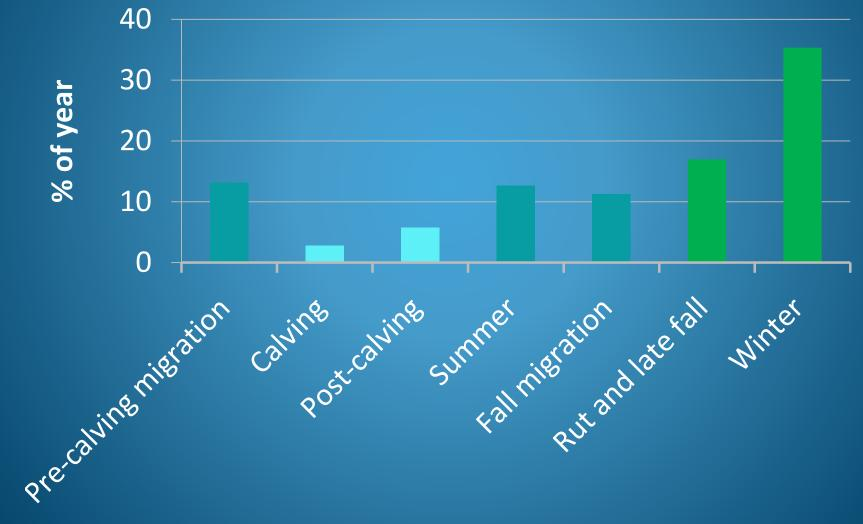




When needed – when caribou are susceptible to disturbance



Duration of exposure (susceptibility) of caribou



What are Mobile Caribou Conservation Measures?



Flexible Predictable Adaptable What are Mobile Caribou Conservation Measures?

- Mapped area likelihood of encountering caribou
- 2. Site monitoring caribou presence and movements
- 3. Mitigation to reduce effects

Caribou Conservation Areas

Suspend Land Use Permit


Caribou Conservation Area

Land Use Permit release Suspend Land Use Permit

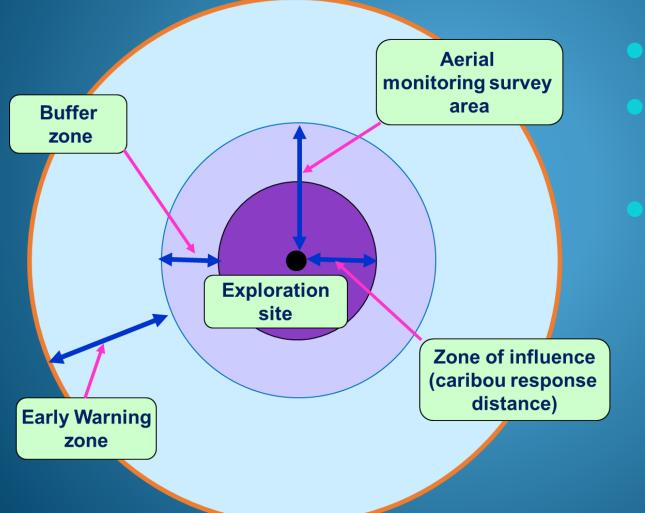
caribou

Land Use Permit release

Monitoring



Monitoring



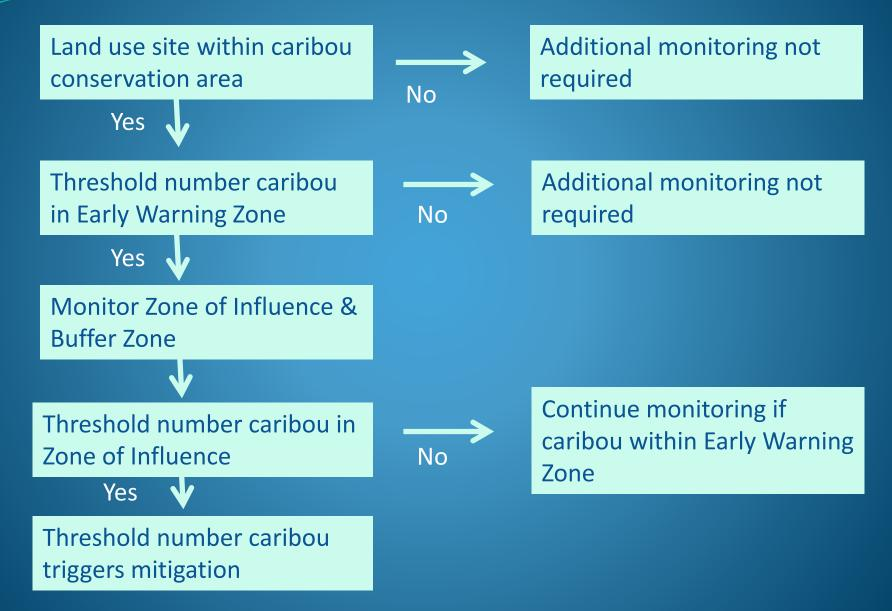
3 zones
Surveillance around site
Outer 2 information zones

Monitoring



Larger zones
during faster
daily movement
Thresholds for
number of
caribou to trigger
mitigation

Decision Tree



Mitigation



Avoid Minimize Adaptable

Water Crossings




"Designated" from the late 1970s Update required

Mobile Caribou Conservation Measures Summary



Flexibility
Predictable rules
Adaptable
Link monitoring and mitigation with caribou susceptibility

Sahtu Pilot Project

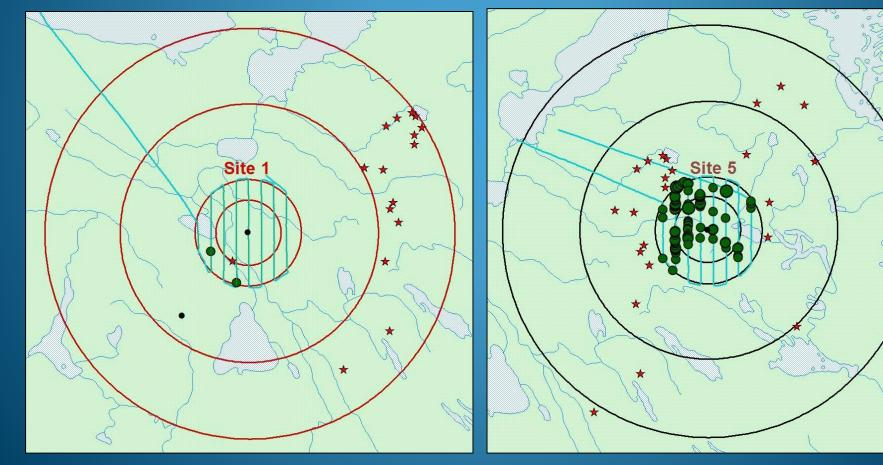


Operational test of aerial monitoring

Sahtu Pilot Project

No Action

Suspension



Sahtu Pilot Project



Zones and aerial surveys effective for site-specific information to land use managers

