Dolphin and Union Caribou Population Status





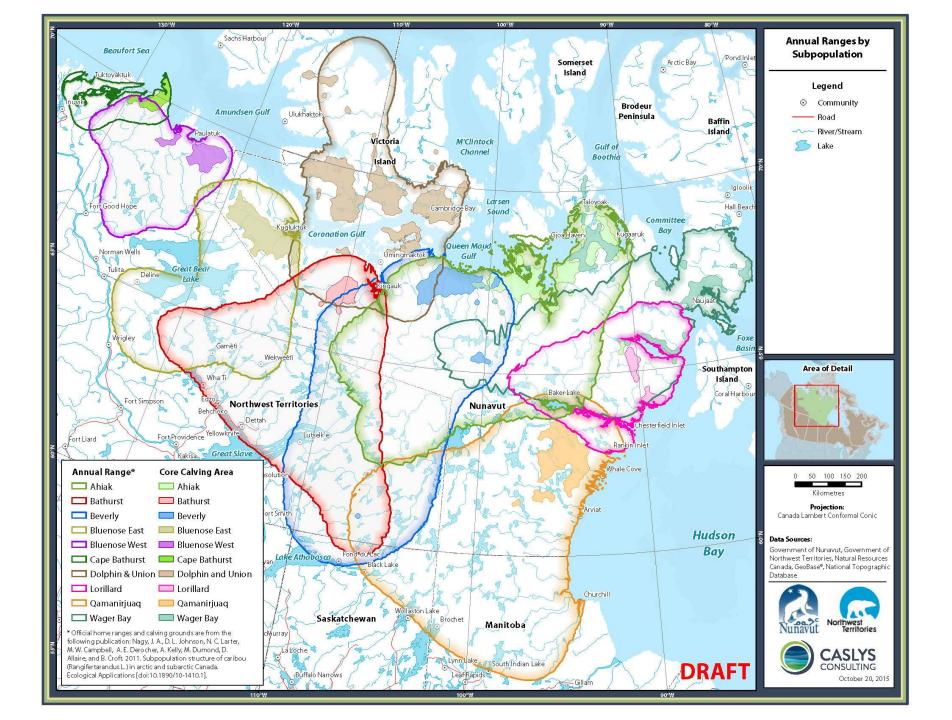




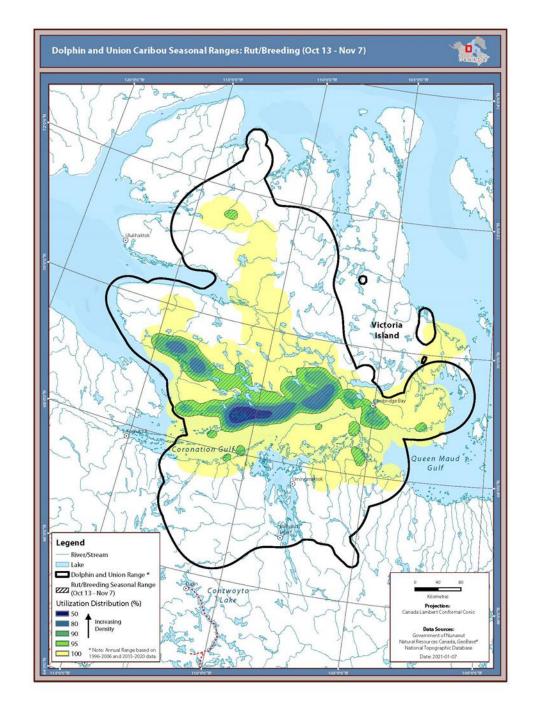
Produced by: Mitch Campbell Kivalliq Wildlife Biologist Nunavut Department of Environment P.O. Box 120 Arviat, NU, XOC 0E0

Ph: (867)857-3171 / Fax: (867)857-2986

The contents of this presentation contain draft results And are not to be cited, published or distributed without written permission of the Author.



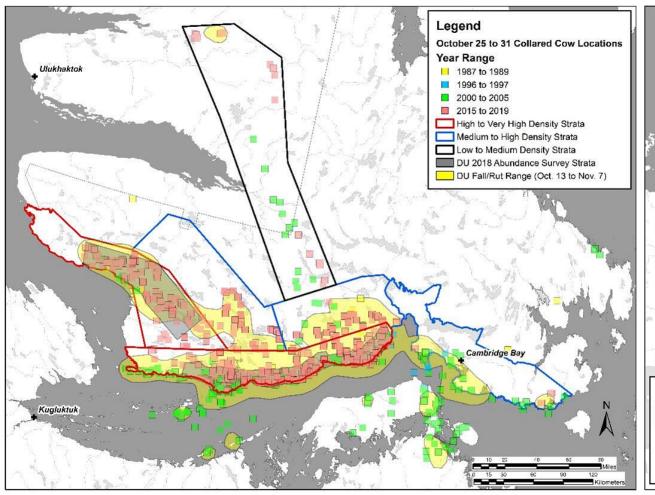
- The Dolphin and Union (DU) caribou annual and fall/rutting (Oct. 13 to Nov. 7) range; 1997-2006 and 2015-2020.

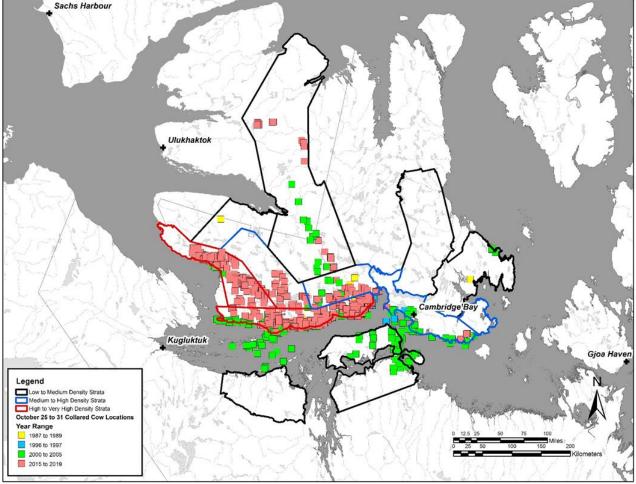


Methods

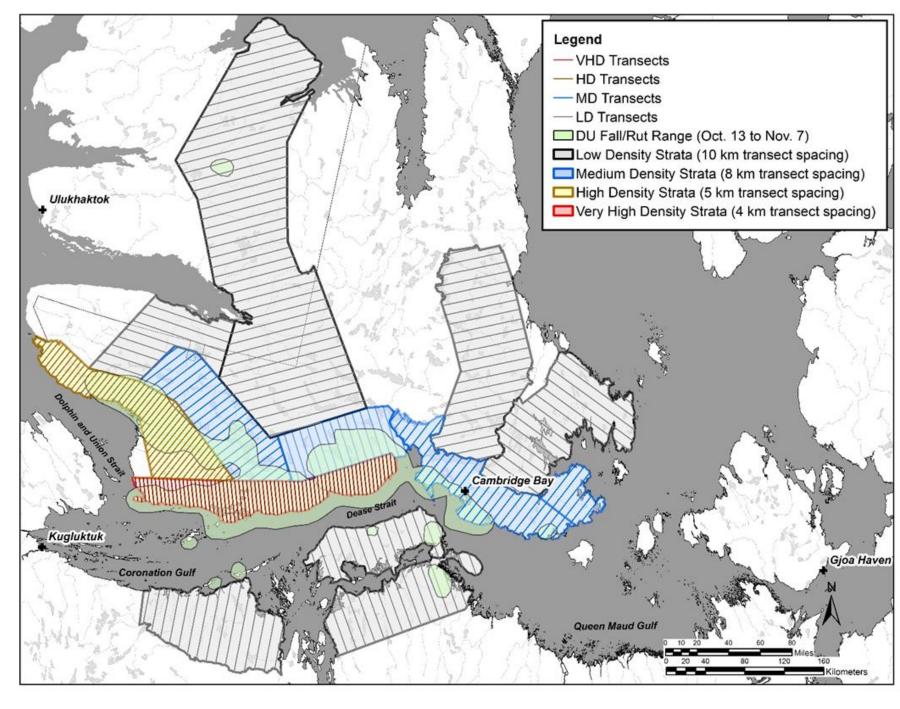
- The initial DU fall 2020 survey stratification based solely on DU caribou telemetry data and past DU abundance survey strata.

- Final strata selection with the inclusion of community-based IQ collected during the pre-survey consultation process.

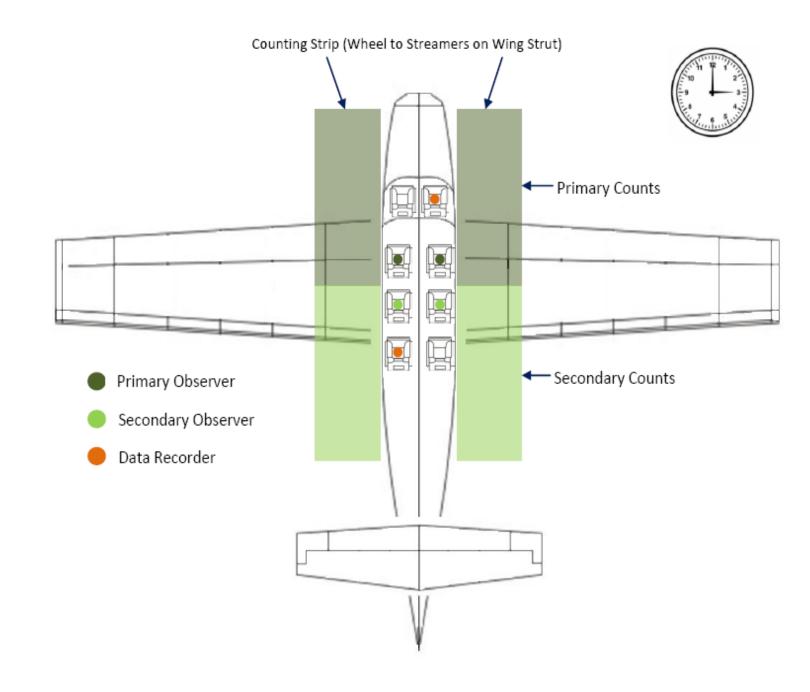




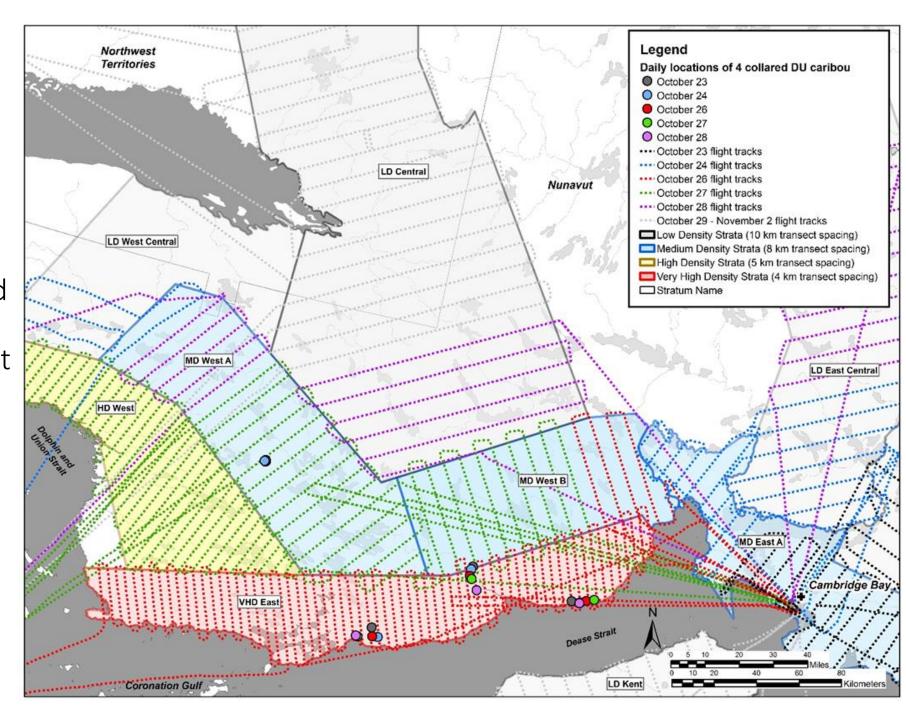
- -DU fall 2020 survey strata placement and transect effort relative to DU late fall range (green shading).
- Strata and transect effort based on historic survey observations, cumulative caribou telemetry data, IQ from the communities of Cambridge Bay, Kugluktuk, and Ulukhaktok, predicted weather windows and budgetary constraints.

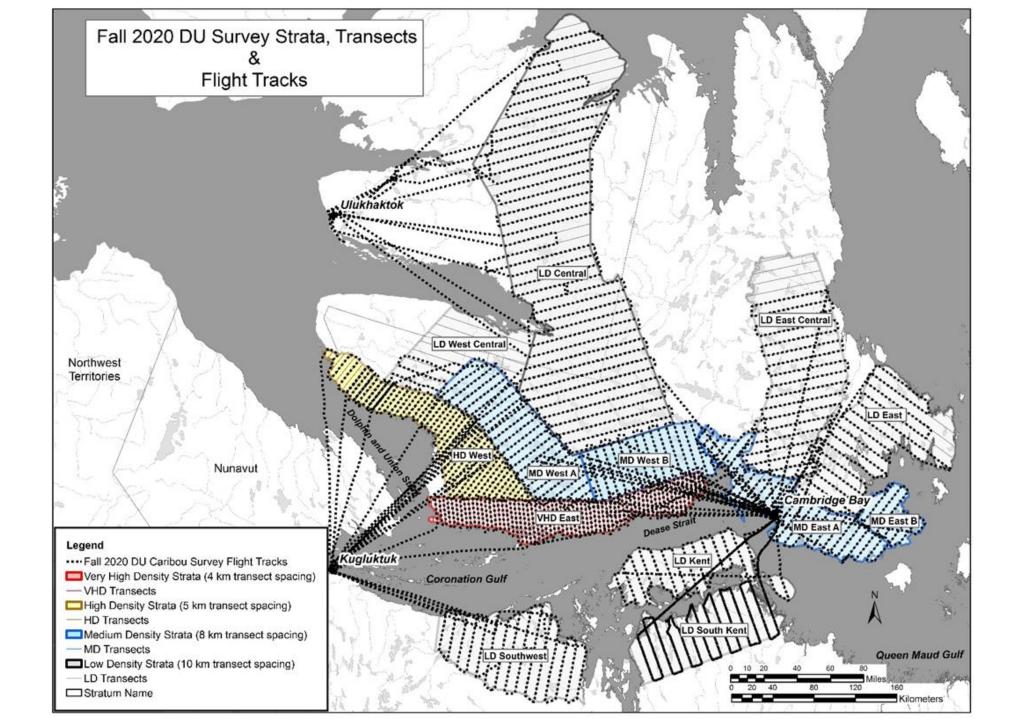


- The Double Observer Pair/distance sampling Method.



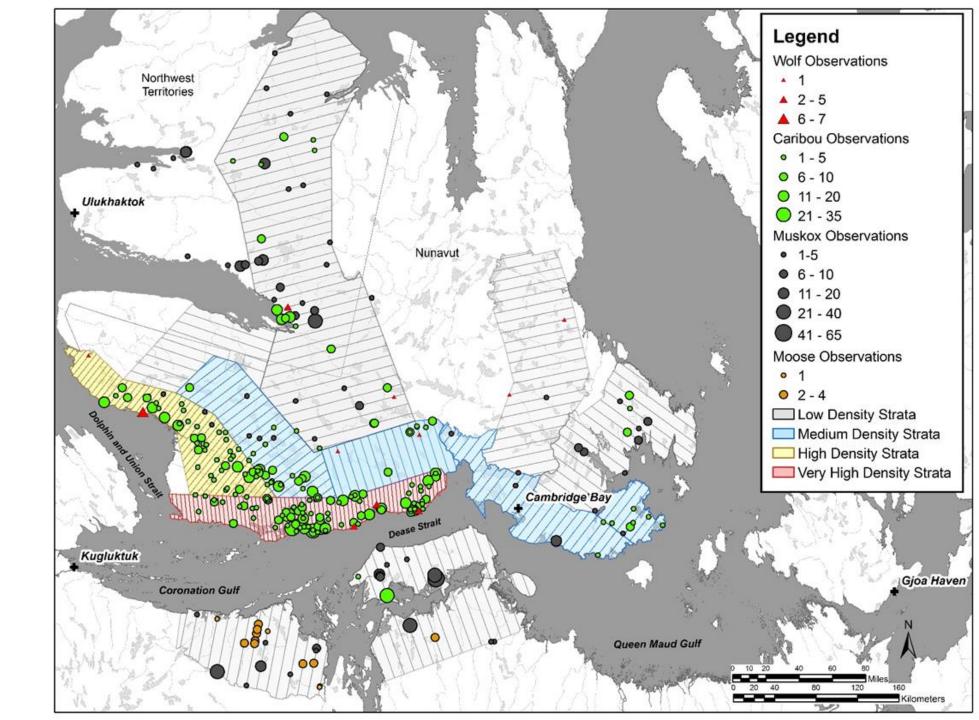
- Daily flight tracks compared to daily collared caribou locations throughout the first 6 days of the fall 2020 DU abundance survey.





Results

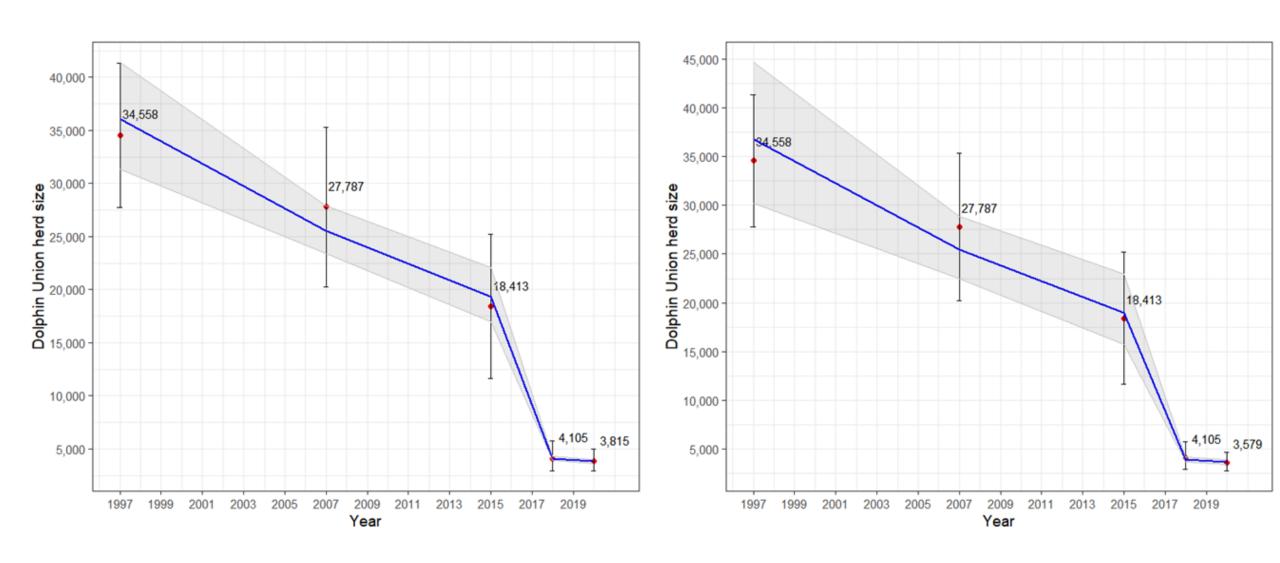
- DU 2020 survey observations.



Strata	Strata_Name	Caribou counted	Abundance (N)	SE	Confidence Interval		CV	
Victoria Island strata								
VHDE	High_Density_East	665	1,487	275.3	1,034	2,139	0.19	
HDW	High_Density_West	262	821	164.4	554	1,217	0.20	
MDEa	Medium_Density_East_A	1	5	5.9	1	33	1.08	
MDEb	Medium_Density_East_B	22	130	48.7	58	290	0.37	
MDWa	Medium_Density_West_A	150	470	121.3	281	784	0.26	
MDWb	Medium_Density_West_B	26	89	37.3	38	207	0.42	
LDC	Low_Density_Central	124	511	140.5	297	879	0.27	100
LDE	Low_Density_East	14	65	41.5	19	225	0.63	1000
LDWC	Low_Density_West_Central	0	0				0.00	
LDEC	Low_Density_East_Central	0	0				0.00	
	Total	1,264	3,579	476.5	2,758	4,644	0.13	
Mainland strata								
LDKP	Low_Density_Kent_Penninsula	66	236	174.9	57	980	0.74	
LDSK	Low_Density_South_Kent	0	0				0.00	
LDSW	Low_Density_South_West	0	0				0.00	
Victoria Island + Mainland								
Total	Victoria Island + Mainland	1,330	3,815	513.7	2,930	4,966	0.13	

- Abundance estimates

- Population estimates and estimated trends for the Dolphin Union caribou herd between 1997 and 2020.



- DU 2020 Caribou survey observers.



RWO, HTO, and Interjurisdictional Participation

In total, 20 individuals representing the communities of Cambridge Bay, Kugluktuk, and Ulukhaktok took part as observers in the survey effort. Our most sincere thanks go out to the Cambridge Bay observers including Mable Angohiaktok, Richard Ekpakohak, George Hakongak, Jimmy Haniliak, Allen Kapolak, Peter Kapolak, and Gary Maksagak; the Kugluktuk Observers including Regan Adjun, Albert Anavilok, OJ Bernhardt, Darian Evyagotalilak, Jeffery Niptanatiak, Jonathan Niptanatiak, and Antoin Nivingalok; and the Ulukhaktok Observers including Patrick Akhiaktak, Tiffani Akhiaktak, Tom Harvey, Jack Kataoyak, Susie Memogana, and Allen Pogotak. We would also like to thank Amanda Dumond (Kugluktuk Angoniatit Association), and Larry Adjun (Kugluktuk Angoniatit Association), Bobby Greenley, and Beverly Maksagak (Ekaluktutiak HTO), Connie Kapolak (Bathurst Inlet HTO), Bessie Inuktalik (Olokhatomiut HTC), Rosemin Nathoo and (WMAC), and Marsha Branigan (GNWT).

Conclusions

- Results of the 2020 DU caribou survey are consistent with the significant declines detected between the 2015 and 2018 abundance surveys.
- The 2020 survey findings are consistent with IQ and suggest that future surveys should be expanded beyond the coastal survey method, and include both inland & mainland strata.
- Future research should include a more complete, effective, and meaningful inclusion of IQ
 in planning to insure higher quality results, as proven during the 2020 survey effort.
- Population abundance should be carefully monitored, and the frequency of surveys should remain high while numbers are low.
- Monitoring predator and human harvest rates and other forms of anthropogenic mortality are important for effective long-term co-management.
- Telemetry is important for effective abundance survey stratification and the monitoring of changes in movement, behavior, and seasonal range use.
- Future research should look into the identification mechanisms for the observed declines.

Questions?

